

俞

# **Your Travel Game Plan**

Heinz



# Heinz Field PARKING & ACCESS ACCES ACCES ACCES ACCES ACCES ACCES ACCES ACCES ACCES ACCE ACCE

# Want to get the most out of your game day?

Here are a few questions to get you started.



# Are you looking for cash parking on game day?

Consider one of the many less expensive and convenient garages and lots downtown and in Station Square.

If you are paying for parking upon arrival, please consider your direction of travel following the game. Choosing a parking lot or garage close to your exiting route will cut down on travel time.



## Why not take the Light Rail or a water shuttle to the game?

Taking the Light Rail or a water shuttle to Heinz Field is a convenient and fun way to access the North Shore.

PAGE **8** 



# Are you looking for an alternate route home?

If you don't want to wait in post game traffic, try an alternate route home.

PAGE



# Looking for the best game day experience?

Arrive 2 hours early and join the excitement with other fans. There are plenty of activities, live music and food preceding the game.



### Do you have a Pre-Sold parking pass?

If you want to buy Pre-Sold parking or you already have a parking pass for a Pre-Sold parking lot or garage, take a look at the map to ensure you take the quickest route.

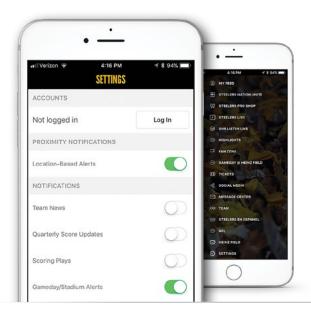
For Lot-Specific Directions, visit HeinzField.com/Stadium/Directions





Heinz Field and Waze have partnered up to give you the best directions—directly to your parking spot!

# Want Live Traffic and Parking **Notifications?**



Visit HeinzField.com/directions for additional travel information.



Download the Official Steelers App and sign up for the gameday/stadium alerts.



Download the Waze App for real-time traffic updates as you drive to the stadium.



#### Other Ways to Get Live Updates

- /heinzfield
- 🕥 @heinzfield
- 102.5 WDVE

#### Call the Traffic & Parking Hotline

412-697-7599



SBURG

# Don't miss out

Don't miss the excitement. Arrive at least 2 hours early to enjoy all that Heinz Field has to offer. Plus, avoid the last minute congestion.





Fans arriving early have the opportunity to be awarded pre-game field passes and other great prizes.

#### JOIN FOR FREE

SteelersNationUnite.com



# For the best experience, enjoy pre-game activities.

←

RIDGEAVE



#### Stage AE

Visit Stage AE for the ultimate Steelers tailgate experience. Admission is FREE.

#### Grab a bite

Looking for somewhere to meet up or grab a bite? There are plenty of great restaurants and bars within walking distance to the stadium.



#### **Station Square**

Station Square has convenient parking and transportation to the North Shore, among other attractions.





### Steelers Nation Unite **1st-In-Goal Promo**

The first 25,000 fans to enter Heinz Field each game will receive a scratch-off card revealing a prize.

#### FedEx Great Hall

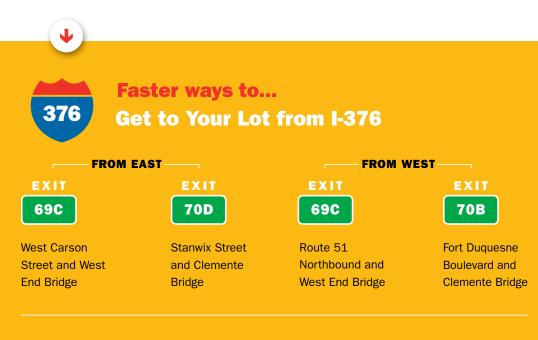
There is plenty to see inside before the game, including live music and tons of Steelers memorabilia!







# Fans with Pre-Sold Parking



279 Get to Your Lot from I-279

**1**A

Fort Duquesne Boulevard and Clemente Bridge



Heinz Field and Waze have partnered up to give you the best directions—directly to your parking spot!

For Lot-Specific Directions, visit HeinzField.com/Directions and/or refer to the back of your Pre-Sold parking pass, which includes a QR code next to the Waze symbol that is linked to your specific lot.



EXIT 1B

Avoid Exit 1B from Ft. Duquesne Bridge to cut down on travel time.

Interested in Buying Pre-Sold Parking? Call or email

Call Of enfai

( **J** 

Alco Parking (412) 323-4455 presoldhelpdesk@alcoparking.com **Rivers Casino** (412) 231-7777 RiversFootballParking@ <u>theriv</u>erscasino.com

**Carnegie Science Center** (412) 261-1993 Ext. 122 Christie.Churetta@ABM.com

# Fans with Pre-Sold Parking



#### Alternate Entry to Gold 1 Garage

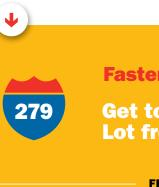
To access the Gold 1 Garage, consider using the entrance on Reedsdale Street. This will significantly reduce your time waiting to park your vehicle in the garage.

Getting to Your Pre-Sold Spot





### Getting to Game Day Cash Parking



### Faster ways to...

Get to Your North Shore Pay Lot from Ft. Duquesne Bridge



To Rivers Casino, Beaver Avenue and Western Avenue Parking

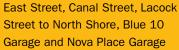




To Rivers Casino, Beaver Avenue and Western Avenue Parking

EXIT

**1C** 





EXIT 1B

Avoid Exit 1B from Ft. Duquesne Bridge to cut down on travel time.

**Before choosing parking, determine your direction of travel after the game.** All downtown garages are a short walk from the stadium or you can ride the Light Rail for FREE from downtown.





### Get to the game faster...

Heinz

Pli

Here are a few alternate modes of transportation.

Park Downto

**Ride the** 

**Rail for** 

**Park in the South** 

**Ride the** 

**Light Rail** 

**Hills for FREE** 

2

LEGEND **BLUE LINE Service** WOOD STREET & PENN STATION & **RED LINE** Service PITTSBURGH GATEWAY STEEL PLAZA 🌜 High Platform Stations MOUNT WASHINGTON 🗩 FIRST AVENUE 🖬 💩 O Low Platform Stops 👆 Wheelchair Accessible Р Park and Ride Lots STATION SQUARE SOUTH SIDE FEE 📔 Pay Lots - Park & Ride ConnectCard Vending Machine 🕽 🖢 SOUTH HILLS JUNCTION 🛑 PALM GARDEN BELTZHOOVER FREE FARE ZONE RIDE FREE DAWN BOGGS 👆 🔵 on the Light Rail between **5. FALLOWFIELD** Allegheny, North Side, HAMPSHIRE O PENNANT Gateway, Wood Street, **BON AIR** WESTFIELD BELASCO Steel Plaza and 🗟 BON AIR 👆 🔵 First Avenue Stations. SHIRAS BEECHVIEW STEVENSON 🔵 👆 🖸 POTOMAC 🕽 DENISE 👆 🔵 **BLUE LINE** RED LINE **RED LINE BLUE LINE** South Hills Villa **Castle Shannon** South Hills Village Library ● 🖢 🖸 DORMONT JUNCTION 🛑 **OVERBROOK** DORMONT SOUTH BANK 🕭 🧲 🔵 🗄 🖬 MT. LEBANON 🧕 MT. LEBANON POPLAR McNEILLY 😓 🔵 KILLARNEY 💩 🧲 ARLINGTON ● 🖢 🖬 CASTLE SHANNON MEMORIAL HALL 📮 🖢 🗢 OVERBROOK JUNCTION **RED LINE** WILLOW & ST ANNE'S **CASTLE SHANNON** SMITH ROAD La Carter Strengton States Control CASSWELL BLUE LINE Library HIGHLAND HILLCREST BETHEL VILLAGE **DETAIL - Downtown** SOUTH DORCHESTER LIEGHENY WEST • & 🖬 🔵 🚞 SOUTH HILLS VILLAGE ALLEGHENY CCAC NORTH SIDE 🔵 LYTLE 🛑 MESTA *NOOD STREET* SOUTH PARK ROAD **BETHEL PARK** GATEWAY MUNROE O SARAH STATION SQUARE LOGAN ROAD KING'S SCHOOL ROAD FREE FARE ZONE FOR LIGHT RAIL BEAGLE SANDY CREEK **BLUE LINE** Library 🗄 🖸 WEST LIBRARY **SOUTH PARK** LIBRARY 🕒 LIBRARY 🖸 🖢 🔵 PortAuthority.org

& ALLEGHENY COAC NORTH SIDE &

STRIP

# Light Rail Transit

**BLUE LINE** Library via Overbrook

#### **BLUE LINE South Hills Village via Overbrook**

#### **RED LINE Castle Shannon via Beechview**

**RED LINE** 

**South Hills Village via Beechview** 

Park at Station Square Ride the Gate ne W/ 7/101 Heinz Park Downtown or in the Strip Ride a Water Shuttle 4 Pittsburgh Luxury Cruises

### Water Transportation

There are several boating options to transport you to Heinz Field from Station Square, Allegheny Wharf at the Clemente Bridge and the Strip. Enjoy the city views as you sail across Pittsburgh's famous three rivers.

#### Station Square Gateway Clipper

Park at Station Square Garage or West Lot

### \$6 PER PERSON

\$6.00 per person each way to Heinz Field.

#### frequency 5-30 MINUTES

Shuttle boards 2 hours

before the game; shuttle

runs every 5-30 minutes

### RETURN TRIPS 3RD QUARTER

Return trips begin in the 3rd quarter and continue until 1 hour after the game.

For more information visit

gatewayclipper.com

until kickoff.

#### **Gateway Clipper Exiting**



If heading West or South, exit on street west of Station Square Garage and turn left onto West Carson Street to Wabash Tunnel (before 11:00 pm) or Liberty Tunnel for direct egress to West I-376 or South to Route 51 and Route 19.



If heading East or North, exit on West Station Square Drive and turn left onto West Carson Street, then merge onto to the Fort Pitt Bridge Northbound.

#### Steelers Game Day Water Shuttle from Downtown

Park for \$6 downtown (see map on page 8) and access from Clemente Bridge

\$5.00 per person each way to Heinz Field; \$8.00 round trip per person. Shuttles begin 2 1/2 hours before the game at the wharf via steps at south end of Clemente Bridge near Ft. Duquesne Boulevard. Return trips begin at the end of the 3rd quarter and continue until 1 hour after the game.

#### **Strip District**

FREE parking close by or for \$6 in public garage at 24th and Railroad Streets

**Steelers Game Day Water Shuttle** from the Strip District

\$8 per person each way to Heinz Field; \$15 round trip per person. One shuttle boards 3 hours before the game. **RESERVATIONS REQUIRED**. Return trip 1 hour after game.

#### Sailgates from 23rd Street, Lockwall One Marina

#### Fantasy yacht is available to ticketed customers before, during and after each game.

\$85.00 roundtrip per person includes food and beverages before game and autograph/ photo session with a former Steelers player. Shuttle boards 3 hours before the game and arrives at Heinz Field 1 hour before the game.

Return trip leaves Heinz Field 30 minutes after the game.

For more information call (412) 221-5466 or visit pittsburghwaterlimo.com





### Heinz Field Partners for **Parking and Access**

#### ALCO Parking Corporation

Downtown, Strip District and North Shore Pre-Sold and Game Day Parking (412) 323-4455 presoldhelpdesk@alcoparking.com www.alcoparking.com

#### Carnegie Science Center

Pre-Sold and Game Day Parking (412) 261-1993 Ext. 122 Christie.Churetta@ABM.com www.CarnegieScienceCenter.org

#### Gateway Clipper

Gateway Clipper Shuttle boats from Station Square (412) 355-7980 www.gatewayclipper.com

#### Demodet District 44

Penndot, District 11 Interstate Construction www.penndot.gov/district11 Cameras — www.511pa.com FREE 511PA Smartphone App

#### **Pittsburgh Luxury Cruises**

Water shuttle boats from Downtown (Clemente Bridge) and from 23rd Street in the Strip District (412) 221-5466 www.pittsburghwaterlimo.com

Pittsburgh Downtown Partnership (PDP)

Downtown Parking Map www.downtownpittsburgh.com/ parking

#### Pittsburgh Parking Authority (PPA)

\$6.00 at seven Downtown Garages (412) 560-7275 www.pittsburghparking.com

Pittsburgh Public Parking Inc. Parking — Charter buses and cash on North Shore (412) 231-5746

#### Port Authority of Allegheny County

FREE Light Rail rides between Downtown and North Shore Stations; South Hills Light Rail (with FREE parking) and Regular Bus Schedules (412) 442-2000 www.portauthority.org

Rivers Casino Pre-Sold and Game Day Parking (412) 231-7777

#### www.riverscasino.com

#### Sports & Exhibition Authority www.pgh-sea.com

#### Station Square Parking

Park at Garage and West Lot to use Gateway Clipper; park at East Lot to use the Light Rail (412) 261-1993 www.stationsquare.com/info/parking

#### Locations

Reedsdale Street Eastbound at Gate B

ि ADA

North Shore Drive Westbound at SW corner of Heinz Field

MARTINDALE ST

REEDSDALE ST

#### **After the Game**

From **Gold Lot 1A/1B, Gold 1 Garage**, and **Red 5 Garage** Exit via General Robinson St. Eastbound to Mazeroski Way Southbound and North Shore Dr. Westbound.

**Drop-off and Pick-up** 

W GENERAL ROBINSON

RTH SHORE DRIVE

From **Red 7 Lots** Exit via Reedsdale St. Eastbound; at Mazeroski Way Southbound show ADA ID to police for exception to turn right onto Mazeroski Way Southbound and North Shore Dr. Westbound.

#### Other Ways to Get Live Updates

- f /heinzfield
- 9 @heinzfield
- ◀) 102.5 WDVE

Call the Traffic & Parking Hotline

**412-697-7599** 

## Want Live Traffic and Parking **Notifications?**



Download the Official Steelers App and sign up for the gameday/stadium alerts.



Download the Waze App for real-time traffic updates as you drive to the stadium.









### **To Beaver & Butler Counties**

#### Northwest Pennsylvania and Northeast Ohio (See Map)



I-279 NORTH HOV to North I-279; then North on I-79



#### **ROUTE 65 NORTH**

North on Route 65 (Ohio River Boulevard) and North on I-79

#### To Washington and Southwest Allegheny Counties

West Virginia and Southeast Ohio (See Map)



#### ROUTE 65 NORTH TO I-79 SOUTH

North on Route 65 (Ohio River Boulevard) OR

North on Route 65 (via HOV to North I-279; then take Exit 8 South on Camp Horne Road to North Route 65 at Emsworth)



#### **ROUTE 51 NORTH TO I-79 SOUTH**

North on Route 51 (via North on Route 65; South on McKees Rocks Bridge, North on Route 51; North on Neville Road); then South on I-79



#### ROUTE 60 NORTH TO I-79 SOUTH

South/West on Steuben Street (to Ingram); North on Route 60; then South on I-79 or West on I-376

### ROUTE 50 WEST TO I-376 WEST OR I-79 SOUTH

North on Route 60 (via Noblestown Road); then West on Route 50 to I-376 West (Carnegie) or South I-79 (Carnegie)

# To I-376 East, Route 51 South and Route 19 South

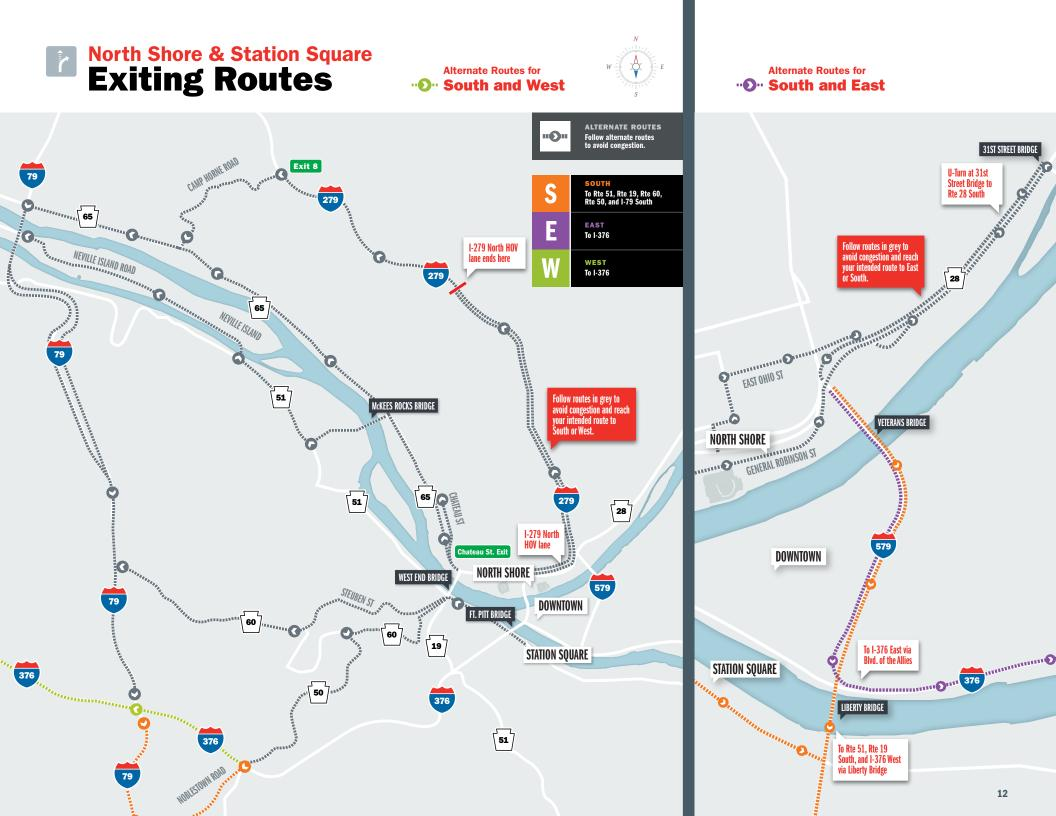
Via I-579 South (Veteran's Bridge). The following are successive steps.

North Shore	to 21 of	to 1-579	to 1-376
		– EXIT – 🖸	- FOLLOW SIGNS

after Events;	Street	SOUTH and	EAST
EAST on	Bridge; at	cross the	via Blvd of
General	traffic signal	Veteran's	the Allies
Robinson	make	Bridge	or to
Street or	a "U" turn to		Rte 19
East Ohio	the LEFT		SOUTH via
Street to Rte	and return		the Liberty
28 NORTH	on Rte		Bridge and
	28 SOUTH		Tunnel

### Exiting the Rivers Casino Garage

- South and West-Consider Route 65 North to I-79
  South to I-376
- West End Bridge-keep moving in right lane; do NOT change lanes; turn right on red to routes in all directions



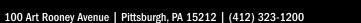


# Fans can get directions directly to their parking spot via

### HeinzField.com/directions

All downtown garages are a short walk from the stadium or you can ride the Light Rail for FREE from downtown.

PAGE





Don't sweat the unexpected hiccups on the road, while using Waze you will get real-time traffic updates as you drive. Meaning, you will get the best directions to your destination regardless of any unexpected closures, accidents or traffic jams.